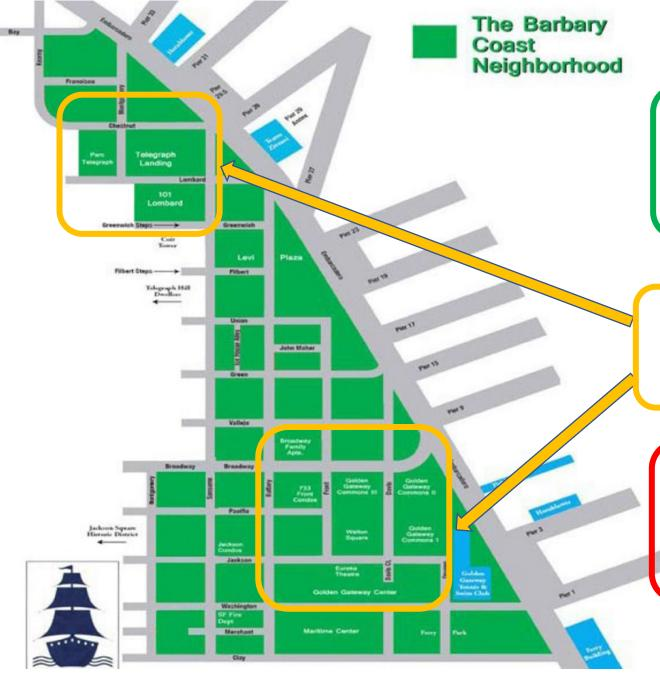




BCNA Safety Goals, Strategy, and Results



Major Residential Neighborhood Zones in the Northern Waterfront

Northern BCNA:

- Condos, Senior Housing Apts*
- Total dwelling units = 988
- Total Constituents ~ 1,976
- Levi Plaza Park, Fisherman's Wharf

Dense residential zones

Southern BCNA:

- Apts, Townhouses, Condos**
- Total dwelling units = ~ 1,909
- Total Constituents ~ 3,818
- Walton Park, Sue Bierman Park

*Telegraph Landing, 101 Lombard, Parc Telegraph Condos, Senior Housing **Gateway Apts/Townhouses, Gateway Commons Condos, Broadway/ Sansome/Davis Family Apts

BCNA Safety Action Plan: Goals-Strategy (2020-2023)

GOALS

Improve Pedestrian Safety

- SFMTA Quick Build Projects
- Traffic Calming improvements
- Motorized scooter regulations

• Reduce Community Disruption

- Speeding vehicles/Side Shows
- Vehicular Noise
- State Legislation

Extend Personal Security and Property Crime Programs

- SF Safe City Camera Program
- SFPD/City Ambassador Program
- Downtown CBD partnership

STRATEGY

- SFPD Engagement
 - Central Police Advisory Board
 - Community Meetings
 - Coffee with the Captain
 - Increased police presence
 - SFPD/SFFD appreciation

Local-State Government

- SFMTA/DPW engagement
- Monitor/support pedestrian safety and noise legislation (e.g., AB2496 & SB1079)
- Support motorized scooter regulation (Peskin)
- Support Vision Zero goals, activities

• Community Engagement

- SFPD-SFMTA Walk-abouts
- Neighborhood events & forums
- Neighborhood stakeholder meetings





BCNA Safety Committee

NORTHERN BCNA

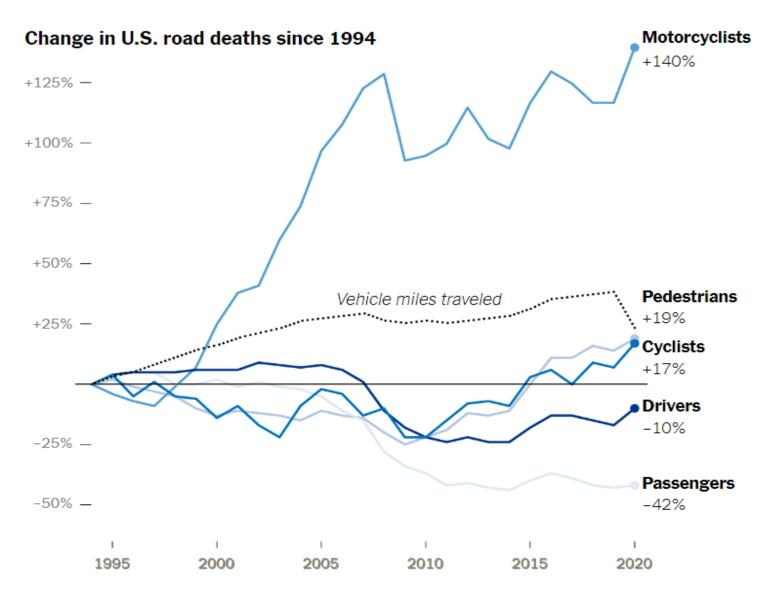
- Paul Liao (co-chair; Telegraph Landing)
- Janice Kursky (Telegraph Landing)
- Frank Hartigan (Telegraph Landing)
- Barry Schiller (Telegraph Landing)
- Catherine Fallis (Parc Telegraph)
- Eveline Tapp (Parc Telegraph)
- Raymond Isola (101 Lombard)

SOUTHERN BCNA

- Rex Hesner (**co-chair**; Gateway Commons)
- Alec Bash (Gateway Tenants Assoc)
- Michele Hennessey (BCNA/GTA Board)
- Kevin Prichard (GTA)
- Anthony Carungay (Gateway GM)
- Michael Faklis (Broadway Apts)
- Shaquay Johnson (Broadway Cove)
- Margie Jones (733 Front HOA)
- Jim Seff (BCNA Board, CPAB; Gateway Commons)

Pedestrian Safety-Community Disruption Goals & Action:

- <u>Significant</u> and <u>measurable</u> reduction in weekend speeding, stunt driving, and excessive noise created by cars and motorcycles on the Embarcadero, and other Barbary Coast thoroughfares.
- Completion of traffic calming installations in Quick-Build I program.
- Increased regulation and enforcement of motorized scooters on sidewalks.



Note: Motorcycle registrations doubled in the U.S. between 2002 and 2020. Sources: U.S. National Highway Traffic Safety Administration; Insurance Institute for Highway Safety The New York

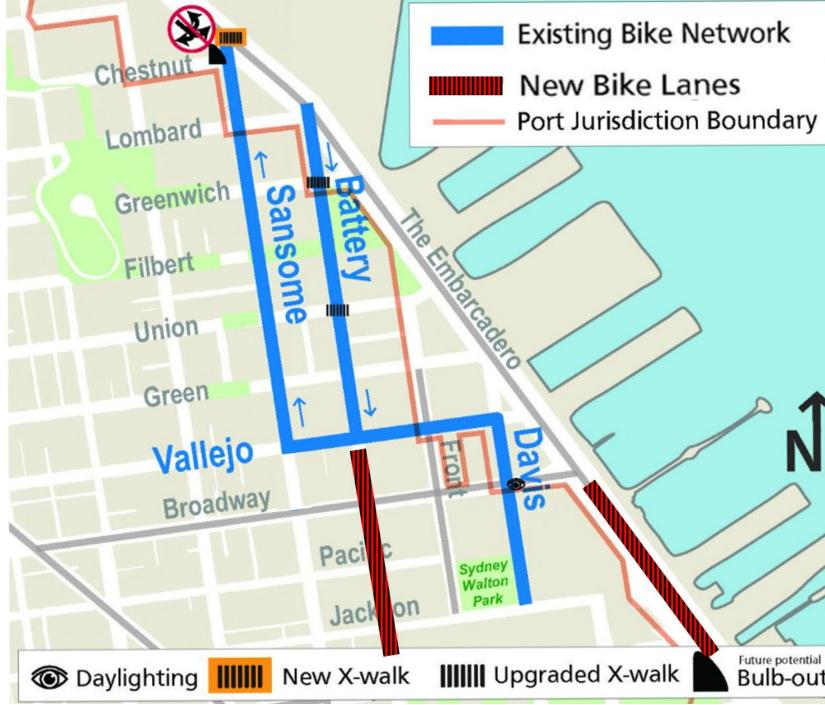
Noise and Reckless Driving: The Embarcadero and Broadway "Drag Strip"



ASSESSMENT (NORTH): SFPD-SFMTA Walk-Abouts Bring Project Modifications

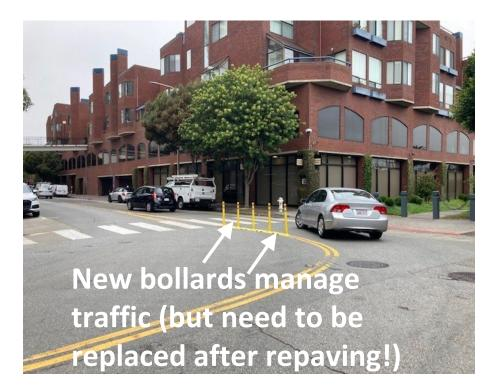
Quick Build I started at the North End Barbary Coast neighborhood in 2019 with **new crosswalks** and **road restrictions**.





BEYOND QUICK-BUILDS: Jackson-Drumm Improvements


The wackiest corner in our neighborhood was done and then undone (due to repaving) by DPW!





IMPROVEMENTS: Beyond Quick-Builds

 Added Curb/crosswalk, traffic dividers, daylighting, and repaving







Quick-Build II: Battery Street Bike-Lane

- Extension of Sansome-Battery Quick Build I improvements
- Dual Bike Lane on eastside Battery from Vallejo-Market Streets
- Drastically change vehicle/traffic flow into/out of South End of Barbary Coast neighborhood
- Remove passenger loadings on Battery

Safety Committee Requests

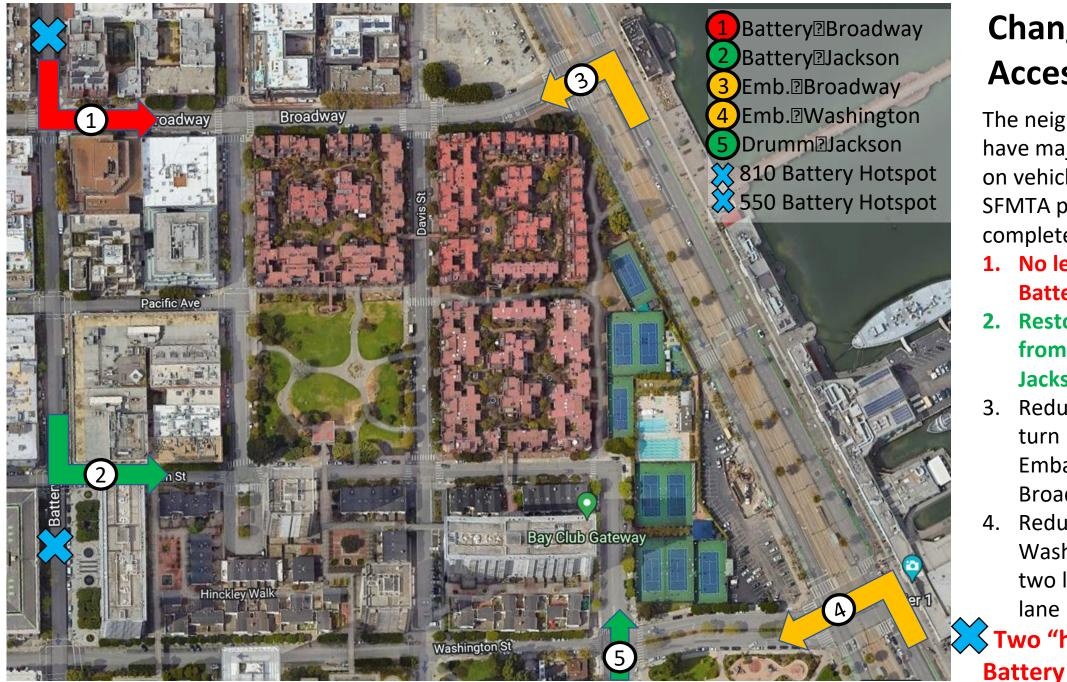
- 1-way bike lanes on Battery & Sansome
- Relocate 2-way bike lane to westside Battery
- Keep left turns on Broadway, Jackson
- Keep passenger loading at curb

Plan modifications by SFMTA

- Keep Jackson Left Turn
- Keep passenger/commercial loading zones on Battery, Washington
- Add passenger loading on Jackson

Continuing challenges

- Pedestrian safety threats at 550 Battery (Gateway Apartments) and 810 Battery (Broadway Family Apartments/Day Care Center)
- Not enough auto curb cuts for school/daycare drop off
- Back up of autos into crosswalks during rush hour driving south to Bay Bridge




Changes to Access

The neighborhood will have major restrictions on vehicle access after SFMTA projects are complete:

- 1. No left turn from Battery to Broadway
- 2. Restored left turn from Battery to Jackson
- Reduction of a left turn lane from the Embarcadero to Broadway
- 4. Reduction of Washington from two lanes to one lane
 Two "hotspots" on

Restricted Broadway turn; Divided Passenger Zone at 810/820 Battery—Kai Ming Preschool & Broadway Family Apartments



Expand Personal Security & Property Crime Prevention Programs

DIANA TAYLOR, BCNA PRESIDENT

Personal Security/Property Crime Goals & Action (2023)

Reports from BCNA Survey (2021) & Stakeholder Meetings (2022)

Increasing Threats to Personal Security and property residents, employees

--Safeway & Starbucks violence—magnet for crime and hungry people

--Daylight assaults, robberies, vandalism—Gateway-Jackson Square hot spots

--Increase in Car Break-ins, Robberies

Northern Embarcadero parking lots, Jackson Square, Gateway-Sue Bierman park

--More mentally-ill and open drug users in the neighborhood

SFPD Central Station (2022) comparison with all 10 stations

- #1 Car Break-ins (712)
- #3 Robberies (328)
- #7 Assaults (220)
- #5 Sexual Assaults (28)
- #9 Homicides (1)

- <u>Near Term Goals</u>: Improve lighting and surveillance cameras in Southern Barbary Coast (SF SafeCity Camera Program)
- <u>Mid Term Goal</u>: Add SFPD or City Community Ambassadors
- <u>Mid Term Goal</u>: Partner with Downtown Community Benefit District's Clean & Safe Streets Program

Improvements & New Crime Prevention Tools




Gateway Management & GTA: new lighting, community events, SFPD appreciation program

North Park/Jackson Square community events

BCNA-GTA events in Walton Square including SFPD











SFSafe City Camera Program in the Barbary Coast (South End)

- High Quality cameras is one tool to extend SFPD capacity
- Cameras aimed at crime hot spots based on data & incidents
 - Hot Spots
 - Pacific/Front Street
 - Safeway/Starbucks
 - Vallejo-Jackson along Front St
 - Gateway open stairways, plazas/bridges
- Crime prevention in public space coverage
- High quality cameras installed, integrated across multiple buildings
- An opportunity extended to the BCNA includes subsidies
- Effective in SF communities: Chinatown, Japantown, Bayview



BCNA Safety Plan: Goals, Actions, Progress & Results

GOALS-ACTION-PROGRESS

- Improve Pedestrian Safety
 - Improve SFMTA Quick Build Projects
 - Add Traffic Calming improvements
 - Add Motorized scooter regulations
- Reduce Community Disruption
 - ↓ Speeding vehicles/Side Shows
 - Vehicular Noise
 - Impact State Legislation
- *Extend* Personal Security and Property Crime Programs (in progress)
 - SF Safe City Camera Program
 - SFPD/City Ambassador Program
 - Downtown CBD partnership

Safety Committee Activities (2023)

- Continue to monitor/improve the QB Projects
- Complete SF SafeCity Camera Program Installation
- Chestnut/Embarcadero traffic improvements (wrong-way driving, emergency vehicle access)
- Sideshow enforcement (Embarcadero, Ferry Building, Washington St)
- Work with SF Port on property crime prevention—North Waterfront parking lots
- Motorized Scooter enforcement
- Improve lighting Vallejo-Jackson
- DowntownSF CBD partnership
- Pedestrian safety threats at base of Telegraph Hill (landslides to Parc Telegraph)